
East Sussex County Council Planning Committee 15 February 2023

East Sussex County Council



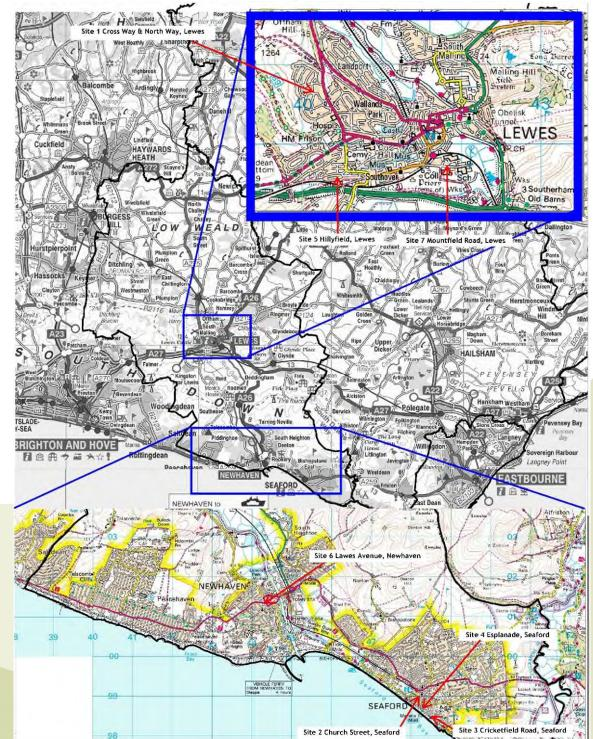
Traffic Regulation Order: Lewes Parking Review 2022

Objections received to changes to parking and waiting restrictions proposed during the latest parking review in Lewes District



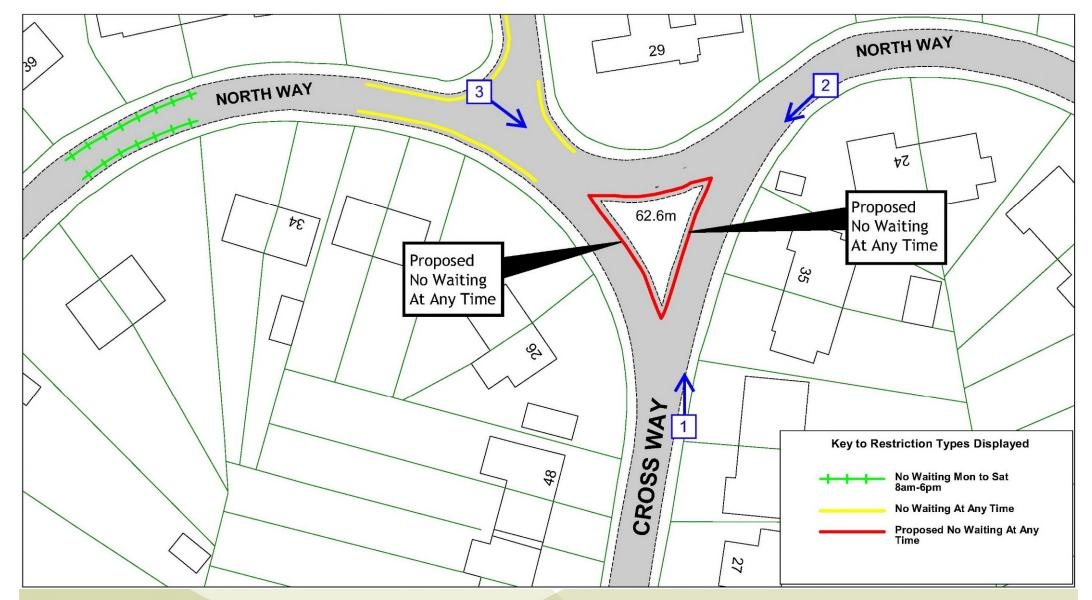
Fast Sussey

Lewes Parking Review 2022 sites attracting objections





Site 1 Cross Way and North Way Lewes



East Sussex County Council





View 1 – Looking north along Cross Way from outside 31 Cross Way

View 2 – Looking south-west across the junction between Cross Way and North Way, from the eastern side of North Way outside number 24



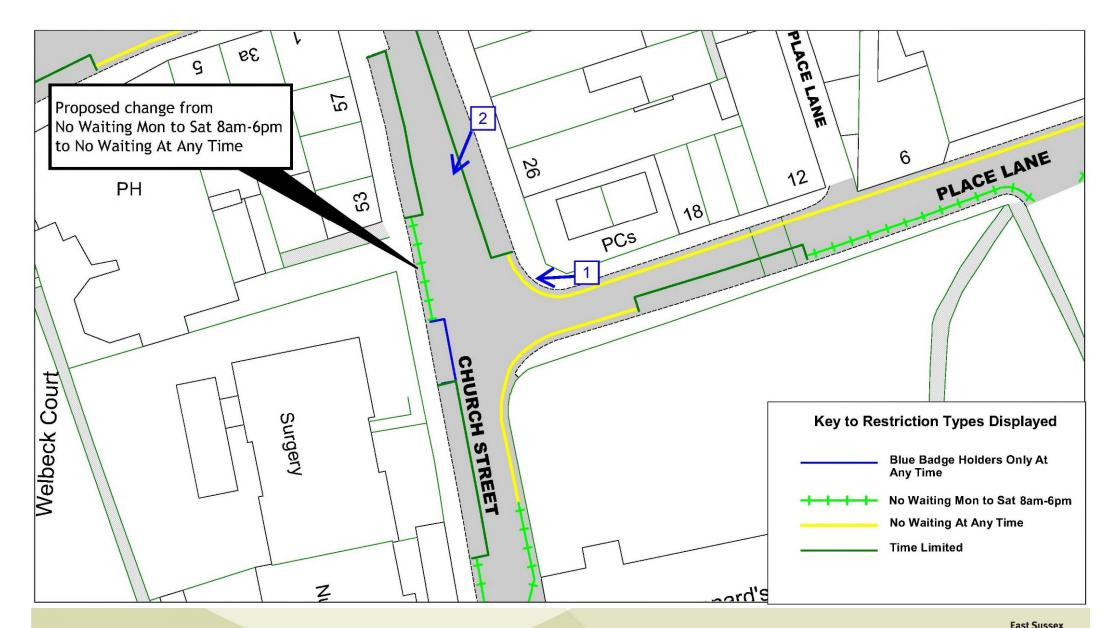


View 3 – Looking south-east across the junction between Cross Way and North Way, from the western side of North Way opposite number 28



v Counci

Site 2 Church Street Seaford





View 1 – Looking west at existing keep clear markings, from north-east corner of Church Street and Place Lane junction

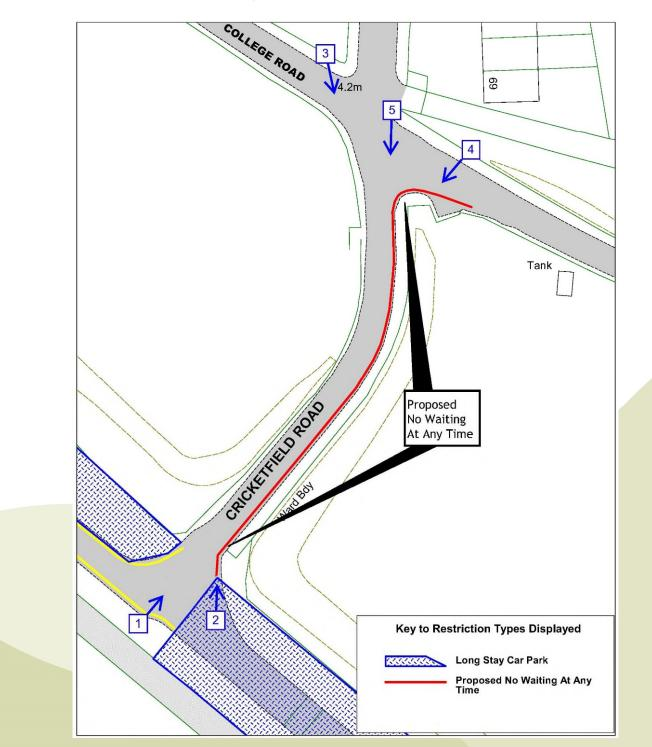




View 2 – Looking south-west, from outside 28 Church Street



Site 3 Cricketfield Road and College Road Seaford



East Sussex County Council

View 1 – Looking north-east from the junction of Cricketfield Road and Esplanade ¹²



View 2 – Looking north, towards the bus stop, from the eastern corner of the junction of Cricketfield Road and Esplanade.





View 3 – Looking south-east from the north side of the junction of Cricketfield Road and College Road



East Sussex County Council

View 4 – Looking south-west, at the north-east corner of the junction of Cricketfield Road and College Road, from boundary of 69 Cricketfield Road



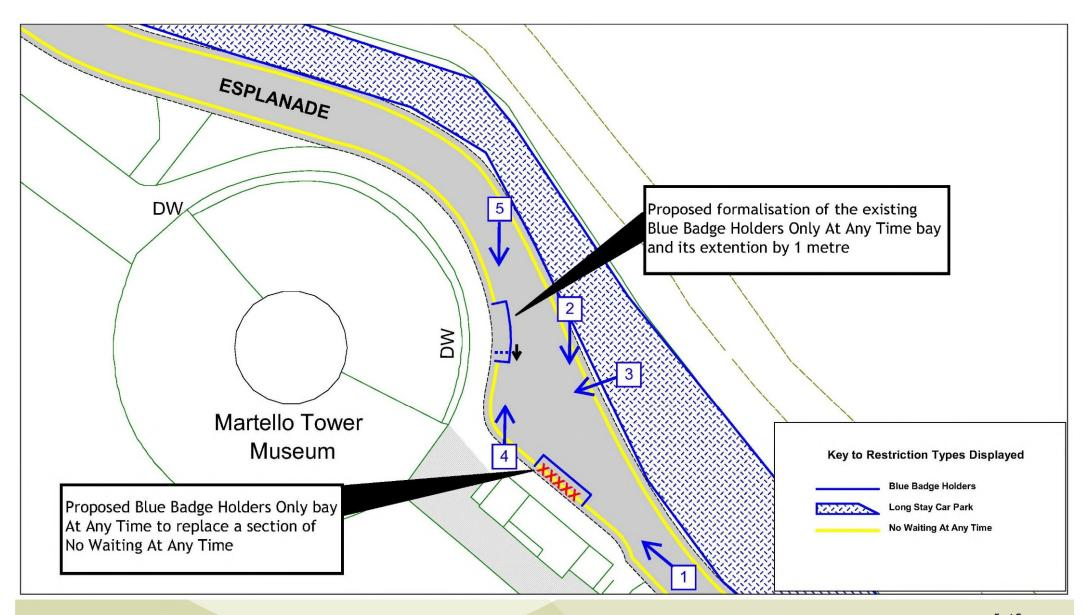




View 5 – Looking south along Cricketfield Road, from the junction of Cricketfield Road and College Road



East Sussex County Council







View 1 – Looking north-west towards Martello Tower Museum, from south-east end of toilet block



East Sussex County Council

View 2 – Looking south at the toilet block, from the opposite side of the road



View 3 – Looking south-west towards the existing blue badge holders only bay, from the opposite side of the road



View 4 – Looking North at the existing blue badge holders only bay, from outside the toilet block



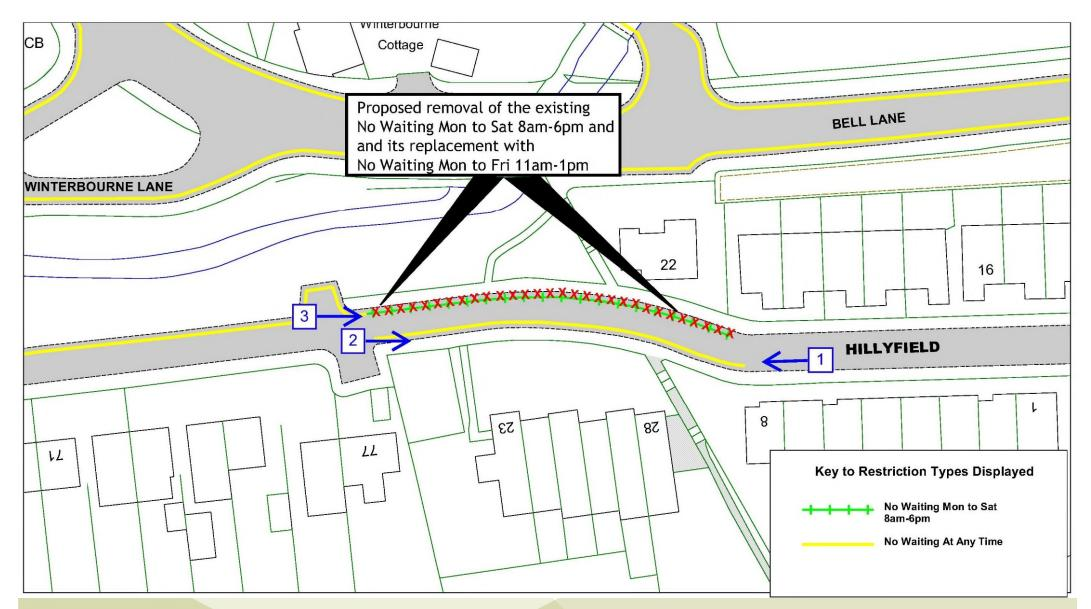
East Sussex County Council

View 5 – Looking South at the existing blue badge holders only bay





Site 5 Hillyfield Lewes



East Sussex County Council



View 1 – Looking west along Hillyfield from outside number 8



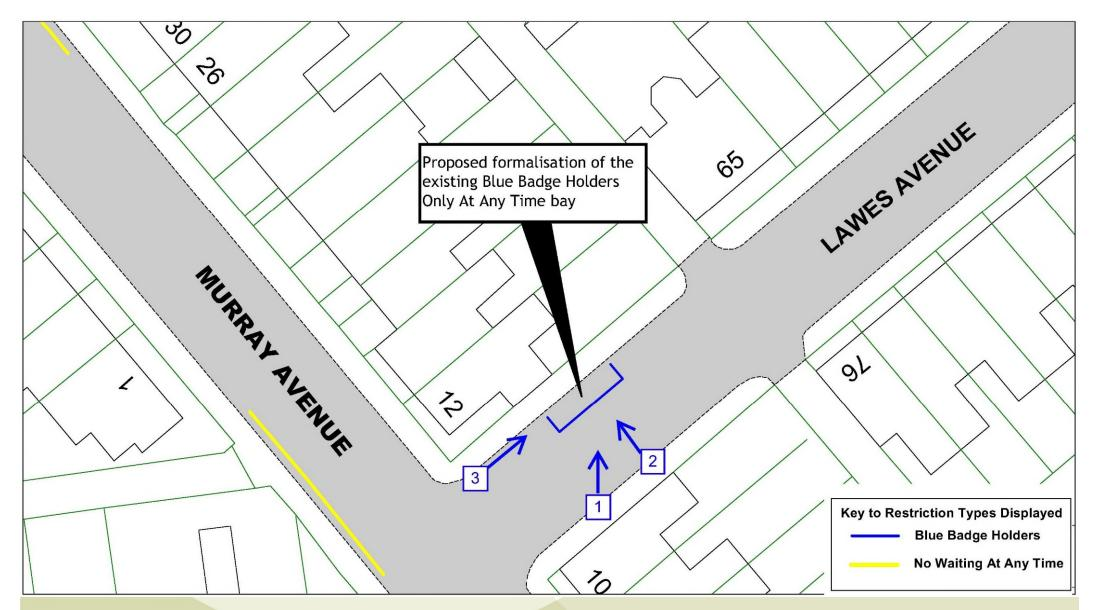
View 2 – Looking east along Hillyfield, from the end of Winterbourne Close, outside number 77 Winterbourne Close



View 3 – Looking east along Hillyfield, from the end of Winterbourne Close, opposite number 76 Winterbourne Close



Site 6 Lawes Avenue Newhaven








View 1 – Looking north from opposite side of Lawes Avenue, from outside 10 Murray Avenue



View 2 – Looking north-west from opposite side of Lawes Avenue, from outside 10 Murray Avenue



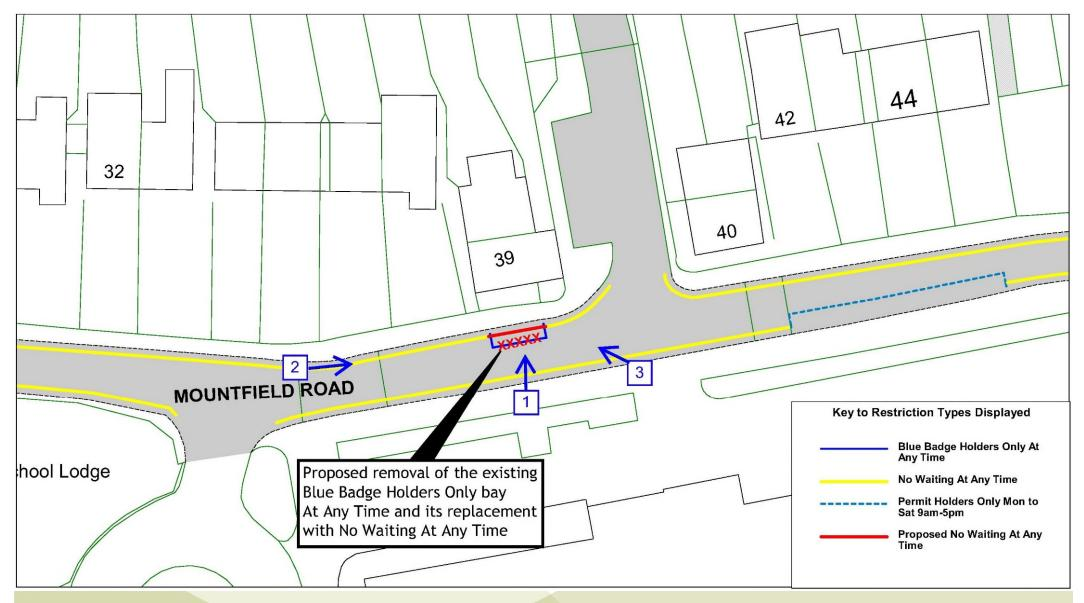
View 3 – Looking north-east from the junction of Murray Avenue and the northwest side of Lawes Avenue







Site 7 Mountfield Road Lewes








View 1 – Looking north at the bay from the opposite side of the road



View 2 – Looking east along Mountfield Road from outside number 36





View 3 – Looking north-west from exit of Priory School car park



Traffic Regulation Order: Lewes Parking Review 2022

Objections received to changes to parking and waiting restrictions proposed during the latest parking review in Lewes District



Fast Sussey